

Fig 1 – General map of Chu-Ili mountains showing location of petroglyph sites


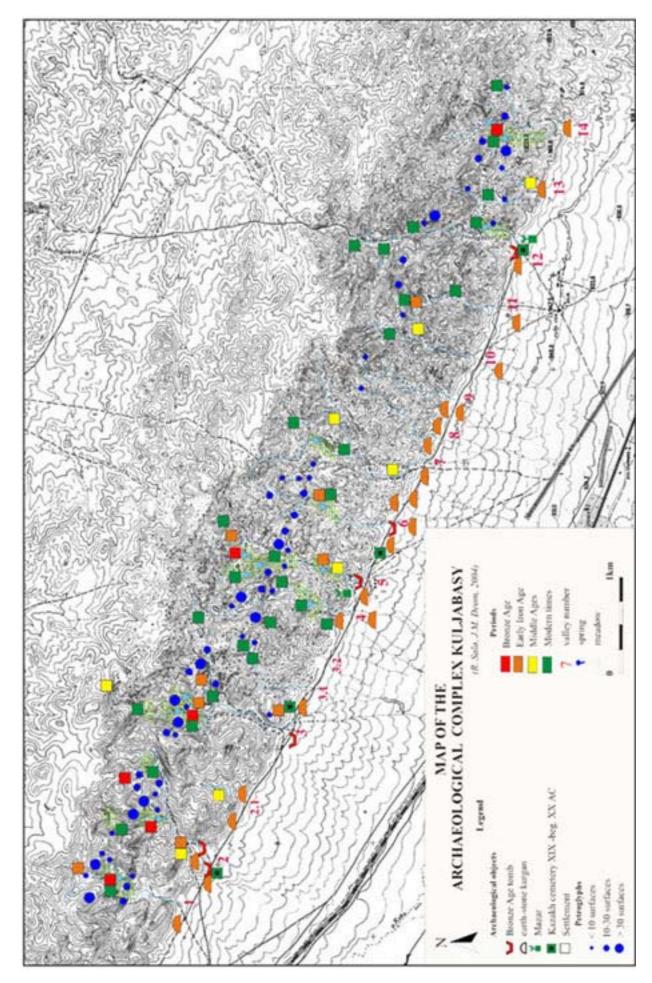


Fig 2 – View of Kuljabasy West



 $Fig\ 3-Geo-archaeological\ map\ of\ the\ Kuljabasy\ complex$




Fig 4 – Archaic period bull, V4G4, Schematic style



Fig 5 – Archaic period bull, V3G3-40, Plastic-striped



 $Fig\ 6-Mid\text{-}Bronze\ period\ horse,\ V3G3$



 $Fig\ 7-Mid\text{-}Bronze\ period\ men\ with\ wolf\ masks,}\ V3G3$



 $Fig\ 8-Mid\text{-}Bronze\ period\ chariot,\ V3G3d$



 $Fig\ 9-Mid\text{-}Bronze\ period\ anthropomorphic\ sun\ figure\ and\ snake,\ V2G2$



 $Fig\ 10-Mid\text{-}Late\ Bronze\ period\ horse\ and\ bull,\ V14G2$



Fig 11 –Late Bronze period archer with animals, V5G2



Fig 12 – Early Iron Saka period mirror, V5G1



Fig 13 – Early Iron Saka period warriors, V5G1



 $Fig\ 14-Early\ Iron\ Saka\ period\ scene\ of\ motherhood,\ V5G1$



 $Fig\ 14-Turkic\ animals,\ V3G4b$